New in WinGPS 5

Route planner for open water and dutch inland waterways.

Easy route setting. For example planning a route from Arnhem to Terschelling over the IJsselmeer never was so simple!

Touch operation on Windows 7 tablets

WinGPS 5 becomes operational on more and more devices. A Windows 7 plotter or touch screen in the cockpit.

Stepless zooming

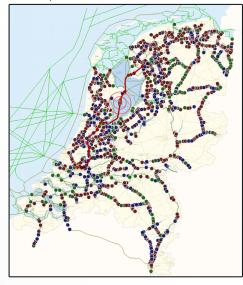
A 3D video card in your laptop enables rapid and almost stepless zooming. Charts remain clear and readable also when following head up.

Bridge and Lock database

Now integrated in WinGPS 5. Easy access to opening hours and other information.

Automatic online updates

Available free updates for charts, GRIB-files, databases and WinGPS 5 are uploaded automatically.





Use WinGPS on every laptop or Windows 7 tablet on board

With WinGPS, digital charts and a GPS mouse, your laptop becomes a modern and low priced navigation system.

To ensure maximum safety, WinGPS Pro and Voyager give the possibility to connect external devices like your board computer and AIS transponder.



System requirements Windows XP, Vista or 7 with Directx 9 Video Card (or higher)

www.stentec.com



versie 5

WinGPS



New series navigation software for your laptop on-board. Equipped with route planner for open water and Dutch inland waterways.








Navigator for starters

Pro for motorboats

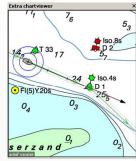
Voyager for sailboats




Navigato

- GPS-positioning with tracking chart
- Route creating on open water and inland Dutch waterways
- Up to date weather information from free GRIB-files
- Anchor watch

Ideal software for starting navigators. Sail or Motor boat, WinGPS 5 Navigator enables you to easily make your voyage plan.



Route-info		×
🔺 Huidige route	Route 10	
« WP aut	omatisch	WP» 🗘
0.4nmile	4.2nmile	14:43:06
DOG	DTGt	ETA
from 1	to 12	29-8-2006
ToR: 12m 30s		
► Volgend waypoint	8	
6.5kn	113°	0.7 nmile
VMG	CTS	DTG
TTG: 6m 21s		
XTE: 12m		width: 100m
Vorig waypoint		7




Pro

- GPS-positioning with tracking chart
- Route creating on open water and inland Dutch waterways
- Actual weather information from free GRIB-files
- Current and tides a.o. NLTides
- NMEA instruments including auto pilot
- Als connection (transponders and receivers)

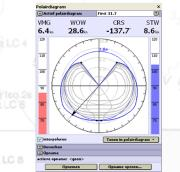


Due to the rotating map option and AIS WinGPS Pro is often used by motor boat and inland waterway skippers.



Voyager

- AIS extrapolation mode for fluent visibility of other AIS ships
- Polar diagram for optimal route planning and maximum speed
- Actual weather and tides information from free GRIB-files
- Interactive route planning
- NMEA instruments connectable (wind, depth meter, autopilot, AIS)
- Future AIS traffic along the route by using the time slide
- Easy setting of "mast routes"



Takes sail boat properties, wind, tides, current and opening times of bridges and locks into account. This provides safety and advantage during competitions.